



A Travel Information Service for New York State

NYMTC PFAC November 20, 2008



New York State Department of Transportation



Vision for 511 NY

New York State's 511 Travel Information System will provide useful, high quality, comprehensive, readily available and accessible travel information in a timely manner to its customers.

- Customers include the traveling public, the commercial sector, and transportation system operators.
- The Goal is to increase travel and transportation satisfaction through:
 - Increased mobility and reliability
 - Enhanced safety and security
 - Environmental sustainability
 - Economic competitiveness





Objectives

- Seek out and use the best information available
 - TRANSCOM Regional Architecture Database
 - Only database of its kind in existence nationally
- Work to ensure the integration of all travel modes
- 511 system will provide consistent and up to date region-based information
- 511 will be "user friendly" and "seamless"
 - Coordination and harmonization of telephone, web offerings, and e-notifications
- Regional interoperability
 - FHWA model deployment





National Deployment Status

- 511 is the number for getting travel info by phone
 - Designated by the FCC in 2000 for use by State DOTs
 - 32 States with partial or complete statewide coverage
 - 115+ million calls since inception
 - Available to 47% of population in 2007
 - 65% of population in 2008
- 8 new States online by end of year
- Canada deploying 511 service
- In NY, 511 will be the "brand" for travel information by
 - Telephone, web sites, and e-notifications







511 NY Deployment Status

- Phone system and web portal complete
- Data from TRANSCOM's 'Regional Architecture' database
 - 511 NY includes all incident and event data in 29 county metro NYC/LI and northern NJ area
- TransAlert system made available in May '08
 - MTA e-notification system featured
- 511 v. 1.0 available now available
 - 2008 ITS World Congress in NYC
 - Rest of the state online by 2009
 - Completing CARS and WTA data fusion



511 NY Deployment Status

IVR Phone System

- Nuance Speech Recognition
- Integrated Multi-Modal / Multi-Agency
- Database Driven Fully Automated IVR-Menu Structure
 - Incident Reporting
 - Call transfer
 - Floodgate messages for ETO and special events
- Customized 'trees' for each of nine calling regions

Website

- Traffic Conditions (Incidents, construction, traffic cameras, speed, weather)
- Transit Conditions (Incidents, construction)
- Statewide Multi-Agency Transit Trip Planner
- Rideshare opportunities
- Travel Links (CVO, Bicycling, Tourism)





Outreach to Stakeholders

Partner agencies

Provide transportation systems and services in the State:

Roadway

Transit

Tourism

• Enforcement/first-responder

Rail

Aviation

Bicycling

• Rideshare

Have info about their systems and services to share with the public, or key insights about customers' needs.

System Users

- Traveling Public
- Commercial Vehicle Operators
- Transportation System Operators

Partners in Information



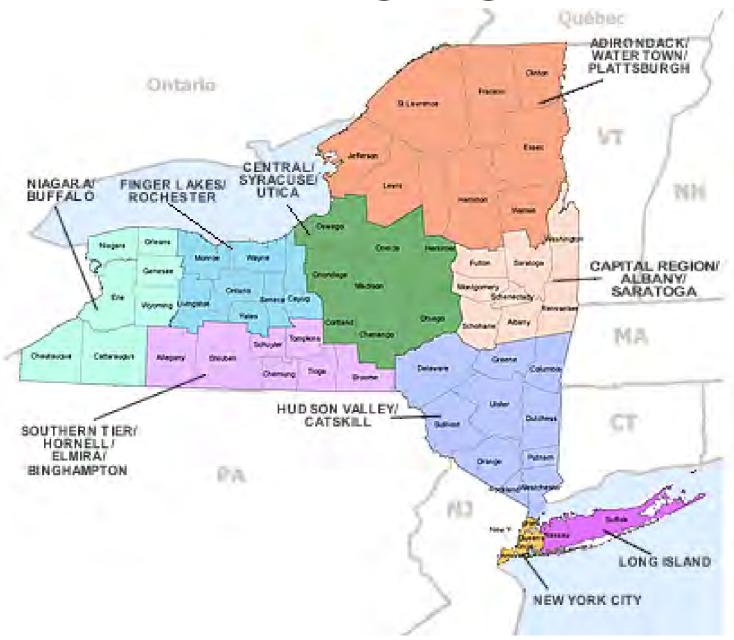


Regional Issues

- Neighboring States & Provinces
 - Share lessons-learned
 - Build on existing relationships and forge new ones
- Interoperability
 - Commonality of tools
 - Telephone menus
 - Mapping symbols
 - Terminology
 - Adherence to standards
 - Properly directing calls
 - Cell phone calls
 - Transferring / redirecting calls
 - Coordination of content and ease-of-use
 - Access to databases and information



511 Calling Regions





TRAFFIC CONDITIONS

TRANSIT CONDITIONS

TRANSIT TRIP PLANNER

RIDE SHARE

TRAVEL LINKS

ALERTS

Y Rangers: Hockey game Madison Square Garden at the Arena (Manhattan) NY Rangers vs Pittsburgh Penguins, Sa

CUSTOMIZE ALERTS



WELCOME TO 511NY

511NY is New York State's official traffic and travel info source. Whether you drive or take public transit, click below for precisely what you need, or simply dial 511 on your phone. Wherever you're going, 511NY is here to get you there.



















TRAFFIC CONDITIONS

TRANSIT CONDITIONS

TRANSIT TRIP PLANNER

RIDE SHARE

TRAVELLINKS

ALERTS

hattan) NY Rangers vs Edmonton Oilers, Monday November 10th, 7:00 PM thru 10:00 PM

CUSTOMIZE ALERTS

Traffic Conditions

Map Legend

🗸 🔷 Closures

Weather / Alerts

] 🚫 Incidents

Special Events

✓ ASS Bridges and Tunnels

Construction

Cameras

Show Speeds

> 50mph

30-49mph

< 30mph

No Info





TRAFFIC CONDITIONS

TRANSIT CONDITIONS

TRANSIT TRIP PLANNER

RIDE SHARE

TRAVEL LINKS

ALERTS | PM, Tuesday February 3rd, 7:00 PM thru 10:00 PM

NY Rangers: Hockey game Madison Square Garden at the

CUSTOMIZE ALERTS

Traffic Conditions

Map Legend



Weather / Alerts

Incidents

Special Events

Bridges and Tunnels

Construction

Cameras

Show Speeds

> 50mph

30-49mph

< 30mph

No Info







TRAFFIC CONDITIONS

TRANSIT CONDITIONS

TRANSIT TRIP PLANNER

RIDE SHARE

TRAVEL LINKS

ALERTS |

day August 27th, 2008, 01:46 PM, 1 acceleration lane of 2 lanes blocked @ EZ-Pass lane

NY Rangers: Hocker

CUSTOMIZE ALERTS

Traffic Conditions

Map Legend

🗌 🔷 Closures

Weather / Alerts

🗌 🚫 Incidents

Special Events

Bridges and Tunnels

☐ ▲ Construction

Cameras

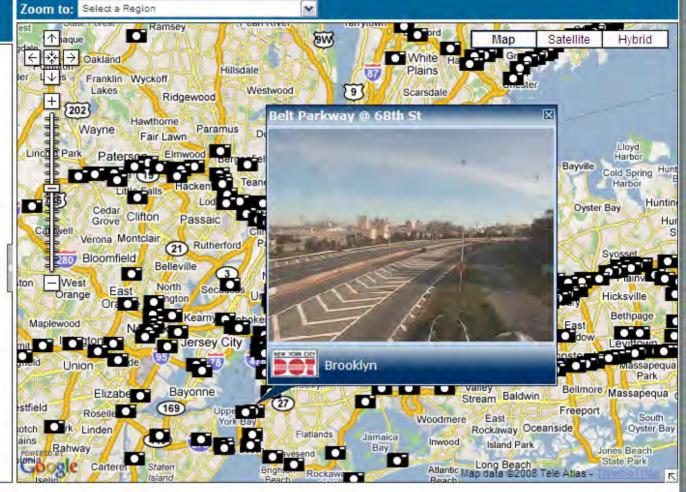
Show Speeds

> 50mph

30-49mph

< 30mph

- No Info







TRAFFIC CONDITIONS

TRANSIT CONDITIONS

TRANSIT TRIP PLANNER

RIDE SHARE

TRAVEL LINKS

ALERTS |

hru 10:00 PM

NY Rangers: Hockey game Madison Square Garden at the Arena (Manhattan) NY Rangers vs At

CUSTOMIZE ALERTS

Traffic Conditions Map Legend Closures Weather / Alerts Incidents Special Events **₽** Bridges and Tunnels Construction **Cameras** Show Speeds > 50mph 30-49mph < 30mph No Info



Transit Incidents Via Regional Architecture







TRAFFIC CONDITIONS

TRANSIT CONDITIONS

TRANSIT PLANNER

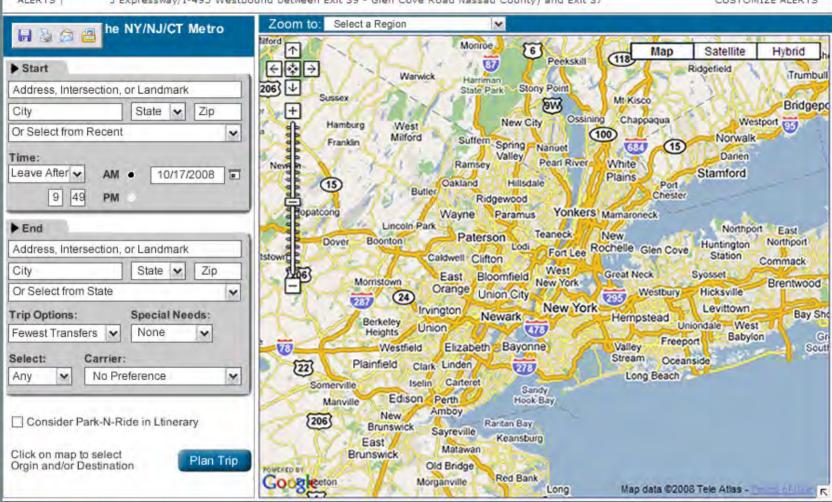
RIDE SHARE

TRAVELLINKS

ALERTS I

d Expressway/I-495 Westbound between Exit 39 - Glen Cove Road Nassau County) and Exit 37

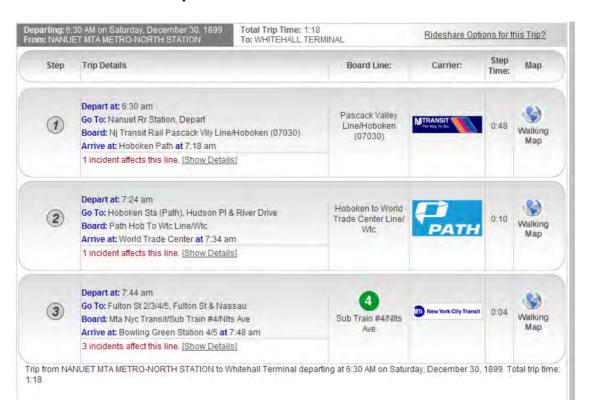
CUSTOMIZE ALERTS





Transit Trip Planner

- Transit Itinerary Planning System
 - **❖ NYS DOT / TRANSCOM**
 - All Transit Schedules for 29 County NY Metro Area
 - Expanding statewide
 - AMTRAK pilot





Park & Ride Information



Serviced By: MTA Metro-North Railroad

NANUET MTA METRO-NORTH STATION

Phone Number Not Provided

Amenities		Fees		Availability	
Security	No	Permit Required	No i	Operator	None
Lighting	Yes	Parking Fee	No	No. of Spaces	229
Telephones	Yes	Hourly Fee (\$/hour)	1	Hrs. of Facility Operation	
Restrooms	No	Daily Fee (\$/Day)	1	Hrs. of Transit Operation	
Food Services	No	Weekly Fee (\$/Week)		Expected Weekday Fillup Time	
Wheelchair Access	Yes	Monthly Fee (\$/Month)	- 1	Expected Weekend Fillup Time	
Bike Racks/Lockers	No	i.	- 1	Operator Comments	
Transit Avaialable	Train	E E	3		





TRAFFIC CONDITIONS

TRANSIT CONDITIONS

TRANSIT PLANNER

RIDE SHARE

TRAVEL LINKS

ALERTS |

Penguins, Saturday October 25th, 7:00 PM thru 10:00 PM, Wednesday December 3rd, 7:00 PM thru 10:00 PM, Moi

CUSTOMIZE ALERTS



Travel Links

Airports Emergency Contacts

Automobile Public Transportation

Bicycling Transportation Agency Links

Clean Air Commercial Vehicles

Mobile Links Ports & Waterways

Tourism Intermodal Facilities

Airports

Link to an airport web site from the following list using our interactive map:

- Airports Scheduled Service and General Aviation
- Airport Access
- Border State Airports







Info Access via Interactive Map







TRAFFIC CONDITIONS

TRANSIT CONDITIONS

TRANSIT PLANNER

RIDE SHARE

TRAVEL LINKS

ALERTS I

NYSDOT - Region 10: Delays on Long Island Expressway/I-495 Westbound betwee

CUSTOMIZE ALERTS

Ride Share

Welcome to your one-stop shopping source for commute information and resources. Alternative commute programs can acquaint New York residents with commute options other than driving alone and to encourage long-term use of carpooling, vanpooling, transit, bicycling and telecommuting.



Commuter Information

The ride-share choices for commuters today are numerous. Using commuter alternatives helps to relieve congestion, to increase transportation capacity, to reduce air and noise pollution, to lessen energy consumption and to protect our health.

Employer Information

Employers also can help by setting up and carrying out a plan that benefits their businesses, enabling them to attract and to retain the best employees and to make it easier for everyone to get around.





TRAFFIC CONDITIONS

TRANSIT CONDITIONS

TRANSIT PLANNER

RIDE SHARE

TRAVEL LINKS

ALERTS I

NYSDOT: culvert repairs on NY 300 both directions above No

CLISTOMIZE ALERTS



Commuter Information

Carpool Information

Amid high fuel prices, carpooling is a flexible, convenient, less-expensive and friendly way to travel. Carpooling also can reduce vehicle emissions to help clean New York's air. All you need is one or two other neonle.

Vanpool Information

Vanpooling is convenient and popular, especially if your workplace is far from home, "Official" vanpools have 7 to 15 passengers, including the driver, who usually rides for free, Many services can help employers, commuters and other travelers start or join a vannool with a common destination.

Park-and-Ride

Park-and-Ride lots can save you money and time. Park at a convenient spot near home and take a carpool or vappool to a central location. Some lots also have commuter bus and transit connections.

Other Tips

How consumers can save when traveling alone or with others.

Carpool

Easy to get going!

- Organize Your Own Carpool
- Free Matching Service Ride-share Service Providers will match you or your group with others heading to similar destinations through free, computer carpool matching,



Save money:





Eye to the Future

- Explore and pursue opportunities:
 - Promote state and regional 'travel and tourism'
 - Promote sustainability
 - Advanced custom services such as 'My 511'
 - Route planning tools
 - Map and video based distribution of travel info to mobile devices
 - RSS and XML feeds
 - Premium services to defray operating costs
 - ISP Partnerships





Questions and Answers

511 NY Project Contact Information:

Todd Westhuis, P.E., Project Director NYSDOT Operations Division 518.485.0887 twesthuis@dot.state.ny.us

Mary Harding, Outreach Coordinator NYSDOT Office of External Relations 518.457.2345 mharding@dot.state.ny.us

www.511ny.org

