#### **NYMTC Brown Bag Lunch**

November 17, 2010





Nicole LaRusso, Senior Vice President, Planning and Economic Development Alliance for Downtown New York



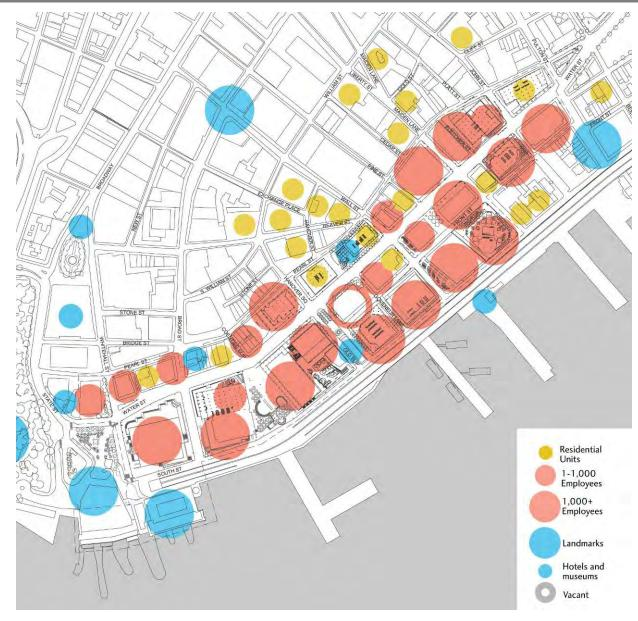
Stephen Whitehouse, Partner
Starr Whitehouse Landscape Architects and Planners







# **Density of user groups**







# **Why Water Street?**

#### Strengths



Improved East River Waterfront



Bookended by Seaport and Battery Park



Part of the dense commercial core



Proximate to historic Stone Street





# **Why Water Street?**

#### Weaknesses



Overly wide street lacking amenities



Feels disconnected and outdated



Underutilized public space



Inconsistent pedestrian experience





#### Water Street Ad Hoc Committee

This study was commissioned by Alliance for Downtown New York

Robert R. Douglass Chairman

Elizabeth H. Berger President

Nicole LaRusso Senior Vice President of Planning and Economic Development

Christopher Reynolds Assistant Vice President of Planning

Gideon Zeus Friedman
Director of Research and Planning

Daria Siegel
Director of Research and Planning

Guillermo Stuart

Director of Infrastructure and Maintenance

Under guidance from Water Street Study ad huc Committee

Harry Bridgwood \*
ad hoc Committee Chair
Executive Vice President, New Water Street Corp.

Michael Berg Associate, Jones Lang LaSalle

Maggie Boepple Former President, Lower Manhattan Cultural Council

Peg Breen
President, New York Landmarks Conservancy

Anita Contini Senior Vice President, CIT

Stephen Diamond Senior Corporate Counsel, Pfizer Resident

Darin Early Vice President, Jones Lang LaSalle

Stephen Friedman\* President, Pace University

Earl Jackson Associate Director, Skidmore, Owings & Merrill Resident

Richard T. Kennedy \*
Senior Director, Cushman & Wakefield
Resident

Leslie Koch

President, Governors Island Preservation and
Education Corporation

Julie Menin\*
Chairperson, Manhattan Community Board 1

Marco Pasanella Owner, Pasanella and Son Vinters Resident

Peter Poulakakos \*
Proprietor, Harry's Steak and Cafe
Resident

Peter Riguardi
President, New York Operations, Jones Lang LaSalle

William C. Rudin \*
President, Rudin Management Company

Samantha Rudin
Associate, Rudin Management Company

Michael Skidmore \*
President, Skidmore Associates
Resident

Kent M. Swig \*
President, Swig Equities

Janell Vaughan
Vice President, General Growth Properties

Anthony L. Watson \*
Chairman and CEO, Emblem Health

Frederick Wunschel \*
Former President, American International
Realty Corp.

#### Designed and produced by Water Street Study Project Team

FXFOWLE Architects Mark Strauss John Schuyler Jason Hsiao

Victoria Mayer

Starr Whitehouse

Sam Schwartz Engineering Douglas Adams Harris Schectman Daniel Schack Jacob Mason

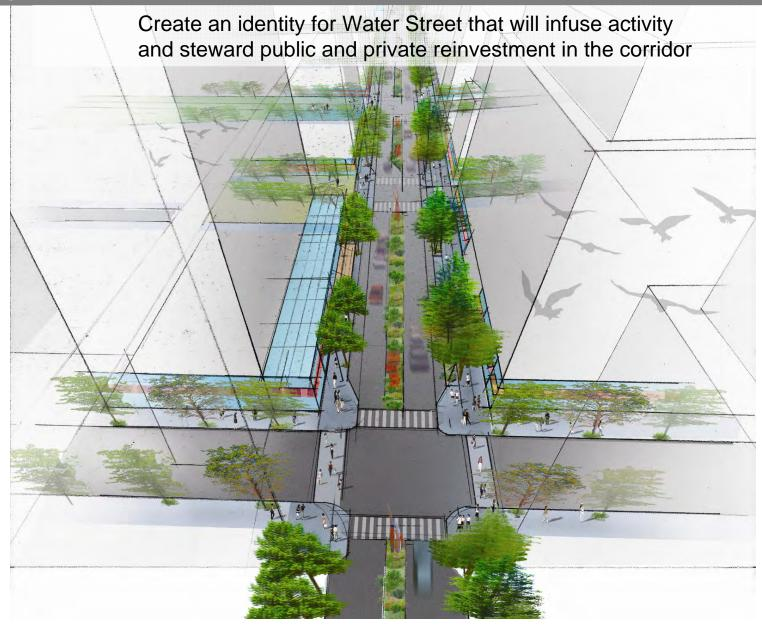
Karin Bacon Events Karin Bacon Victoria Anstead Kaarin Patterson

With JDF Realty L'Observatoire International Sylvia Harris

Downtown

<sup>\*</sup> Denotes Alliance for Downtown New York Board Member

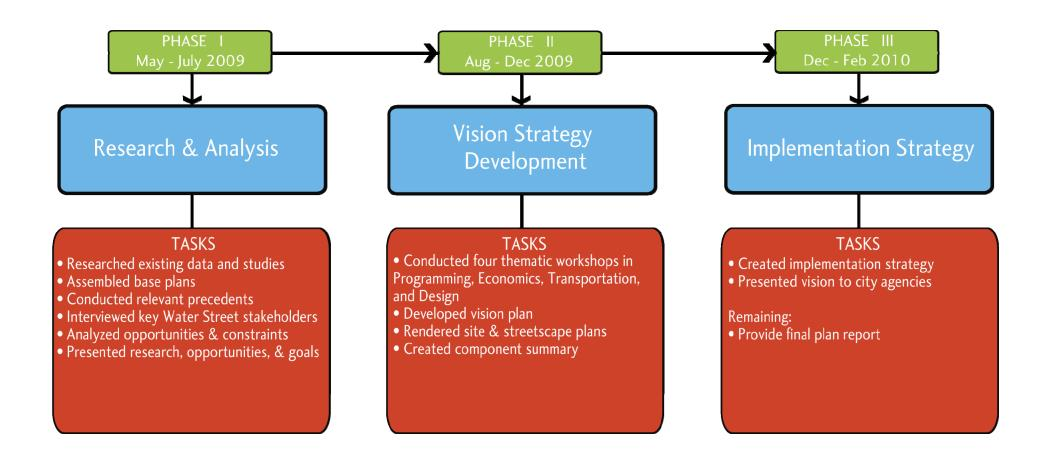
# Study goal







#### **Water Street Study process**





#### **Water Street Study process**



# Significant agency and stakeholder input in workshops and project briefings, including:

- Department of Transportation
- Department of City Planning
- Department of Parks and Recreation
- Economic Development Corporation
- Manhattan Borough President's Office







#### 4 Principles



Water to Water: Strengthen connections to the historic core and waterfront.

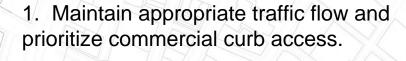
**Space to Place:** Realign public and ground floor spaces to encourage street life.

**Day to Night:** Extend the hours of activity along Water Street.





#### **Anchor to Anchor: Rescale the street**

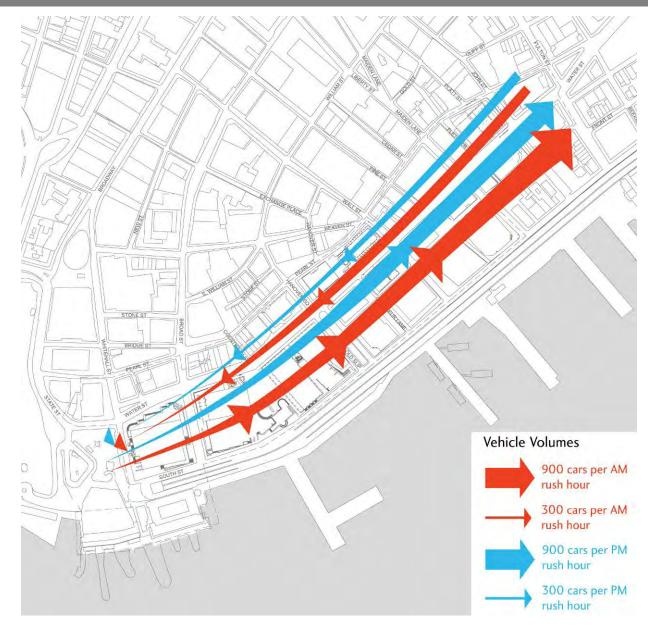


- 2. Create gateways at the street's northern and southern limits.
- 3. Create a pedestrian-oriented environment and facilitate north-south movement.
- 4. Reinforce connections to adjacent transportation nodes.



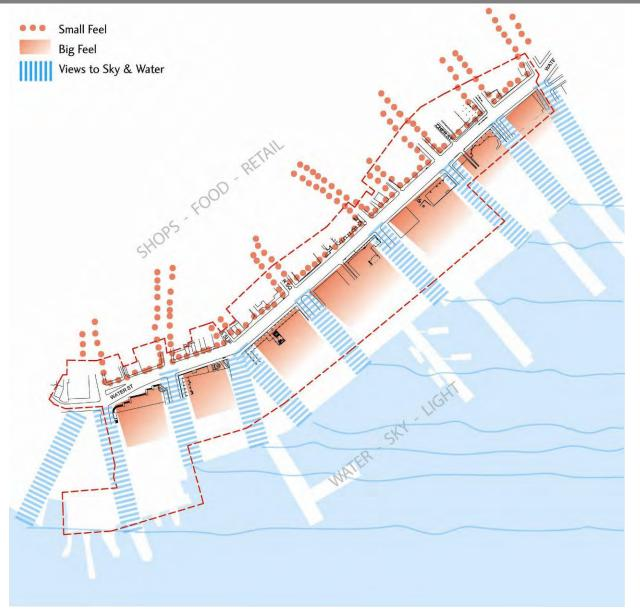


### **Traffic volumes**





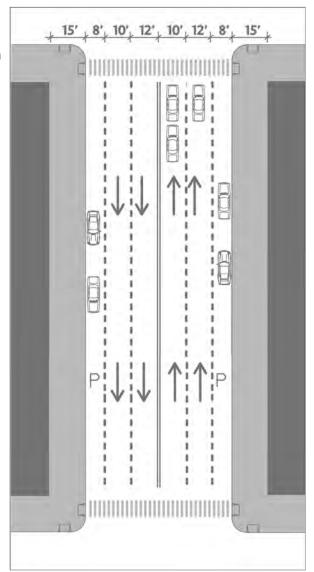
# Neighborhood character

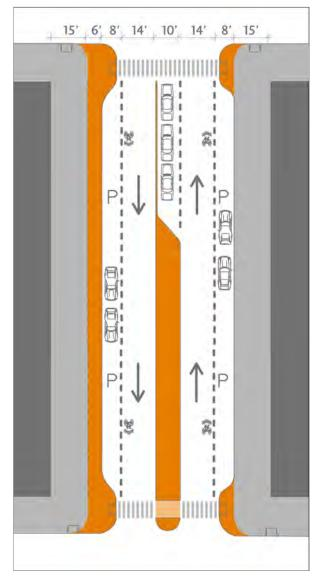




# **Street reconfiguration**

#### **Existing Condition**





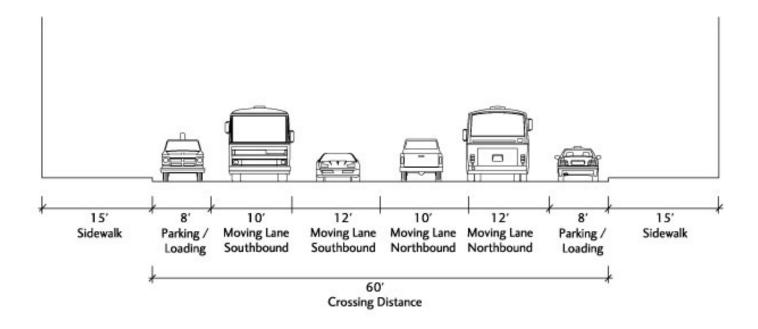
Median and Amenity Strip





### **Street reconfiguration**

#### **Existing section**

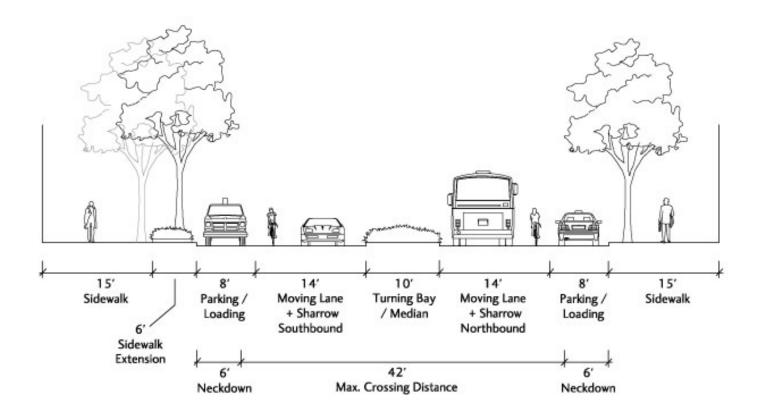






### **Street reconfiguration**

#### Proposed section







# Water Street today

#### Existing configuration view at Old Slip






Proposed configuration view at Old Slip








Proposed configuration view at Old Slip













### Landscape patterns



#### East side:

- 5' Soil zone
- 10' Sidewalk



# Water Street today

Existing sidewalk view North between Fletcher and John Streets







Proposed Western sidewalk view North between Fletcher and John Streets







Proposed Western sidewalk view North between Fletcher and John Streets







# Water and Whitehall

#### Intersection at Whitehall Street, 2009







# Water and Whitehall

#### Proposed plaza at Whitehall Street







#### Water and Whitehall

#### Proposed plaza at Whitehall Street







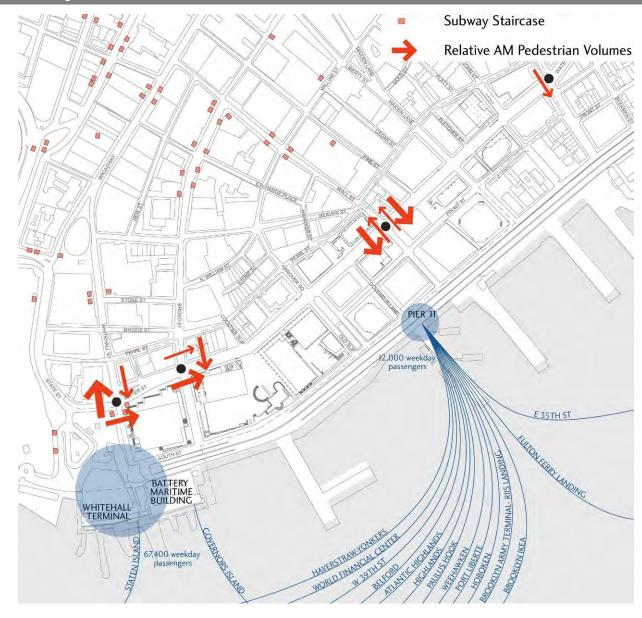
#### Water to Water: Create great public spaces that connect to the waterfront

- 1. Create a physical and programmatic link between Water Street and the East River Esplanade.
- 2. Improve sightlines between historic slips and the East River.
- 3. Expand central open space to create an active, programmable destination.
- 4. Integrate sustainable design into site improvements.





### **Commuter activity**







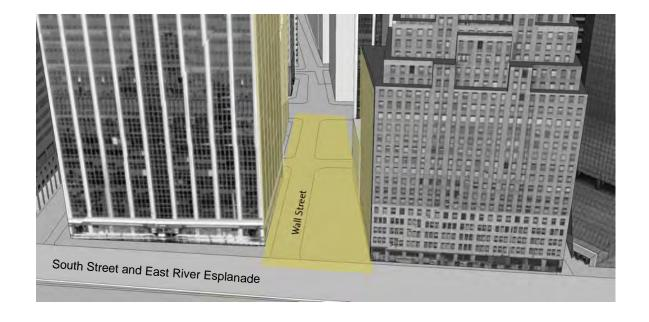
# Conceptual cross street strategy







# **Public space network connections**









# Water Street today

#### Mannahatta Park existing







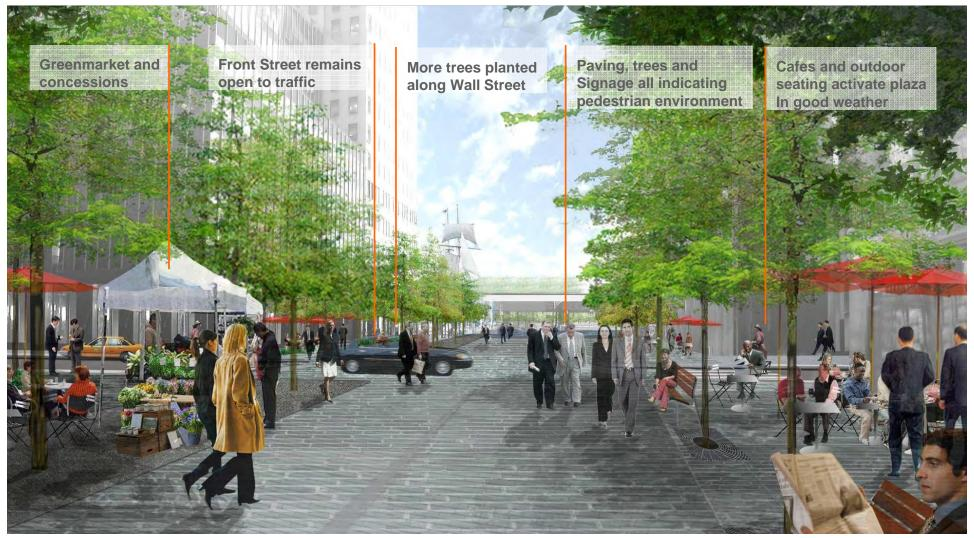
Mannahatta Park destination: passive weekday use







Mannahatta Park destination: passive weekday use







Mannahatta Park destination: active weekend use







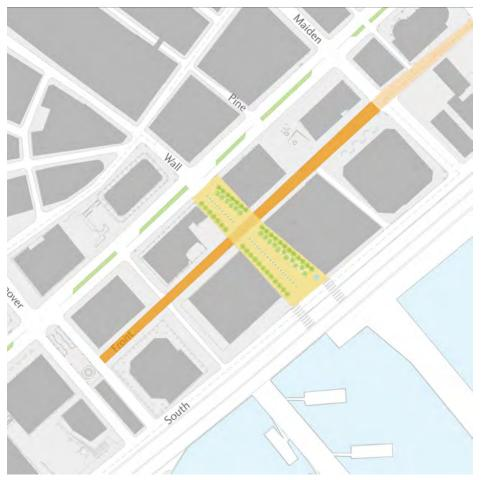
Mannahatta Park destination: active weekend use







# Placemaking on Front Street













WILL BE SELLED A LINE OF THE BELLED A LINE OF THE B

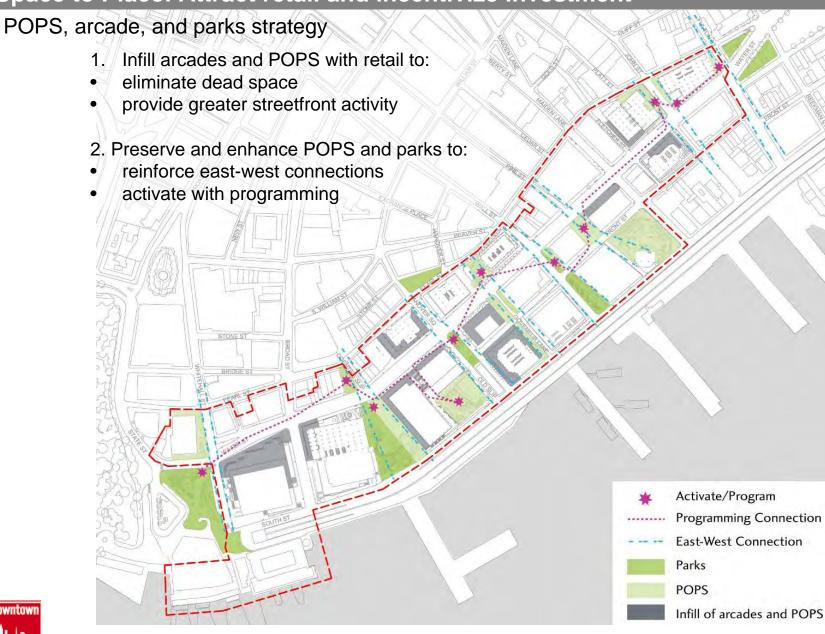
## Space to Place: Attract retail and incentivize investment

- Modify zoning regulations to facilitate re-design and infill of POPS and arcades.
- 2. Reconfigure ground floor spaces to enable new uses.
- 3. Entice retail uses that target workers and extend to residents and tourists.
- 4. Accelerate transformation by incentivizing capital reinvestment.





## Space to Place: Attract retail and incentivize investment





# **Water Street today**

## 80 Pine Street







## 80 Pine Street





## Reconfiguration of ground-floor spaces

#### Exploring minimum to maximum approaches

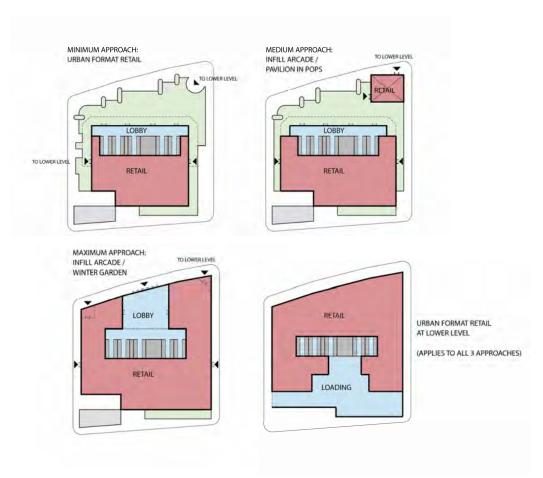
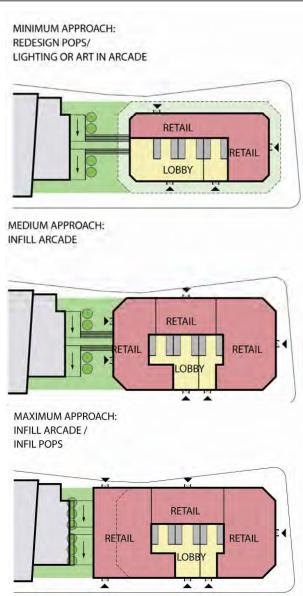


Illustration of varied configurations for 1 New York Plaza (left) and 75 Wall Street (right)







# Water Street today

## 75 Wall Street







#### 75 Wall Street







# **Water Street today**

## One New York Plaza







#### One New York Plaza

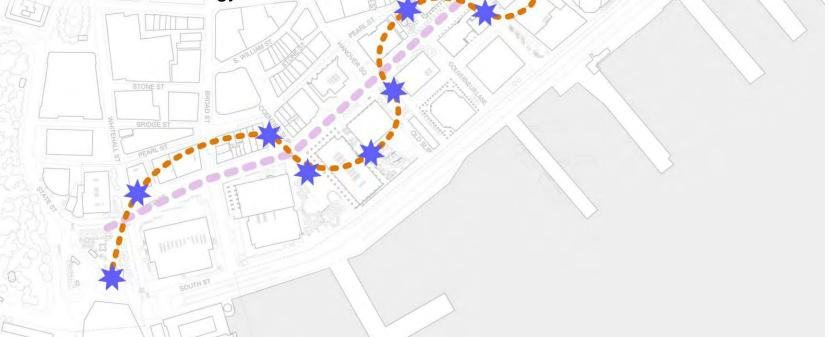







# Day to Night: Extend the hours of activity

- Program open spaces with regular and seasonal events and public art.
- 2. Illuminate pedestrian space and building facades.
- 3. Provide publicly accessible WiFi and other information technology.






# Lighting strategy













# Lighting strategy







# **Arts and programming**










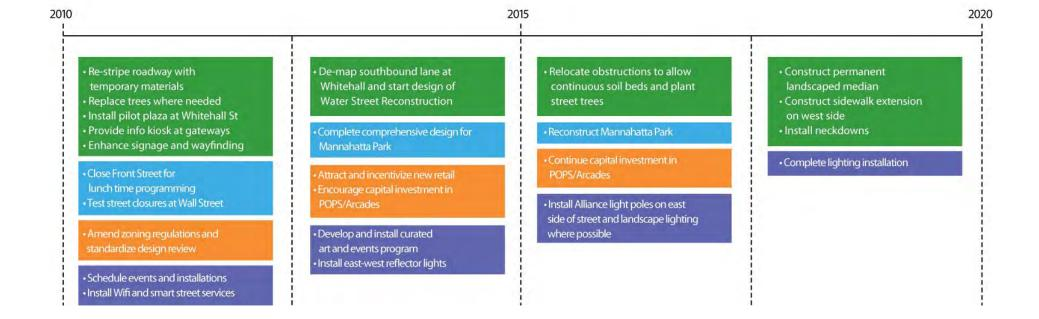








## Potential timeline for implementation





## Water and Whitehall

DOT temporary pedestrian plaza at Whitehall Street







#### **Water Street: A New Approach**

Further information including a link to download the whole report: www.downtownny.com/waterstreet





Nicole LaRusso, Vice President for Economic Development and Planning Alliance for Downtown New York NLaRusso@downtownny.com



Stephen Whitehouse, Partner
Starr Whitehouse Landscape Architects and Planners
SW@starrwhitehouse.com