



Traffic, Travel and Transit Info

A Travel Information Service for New York State

Metropolitan Mobility Network Update December 2, 2008



New York State Department of Transportation



National Deployment Status

- 511 is the number for getting travel info by phone
 - Designated by the FCC in 2000 for use by State DOTs
 - ✤ 32 States with partial or complete statewide coverage
 - 115+ million calls since inception
 - Available to 47% of population in 2007
 - 65% of population in 2008
- 8 new States online by end of year
- Canada deploying 511 service
- In NY, 511 will be the "brand" for travel information by
 - Telephone, web sites, and e-notifications







511 NY Deployment Status

- Phone system and web portal complete
- Data from TRANSCOM's 'Regional Architecture' database
 - 511 NY includes all incident and event data in 29 county metro NYC/LI and northern NJ area
- TransAlert system made available in *May '08* MTA and NJ511 e-notification systems featured
- 511 v. 1.0 available now available
 - 2008 ITS World Congress in NYC
 - Rest of the state online by 2009
 - Completing CARS and WTA data fusion



511 NY Deployment Status

IVR Phone System

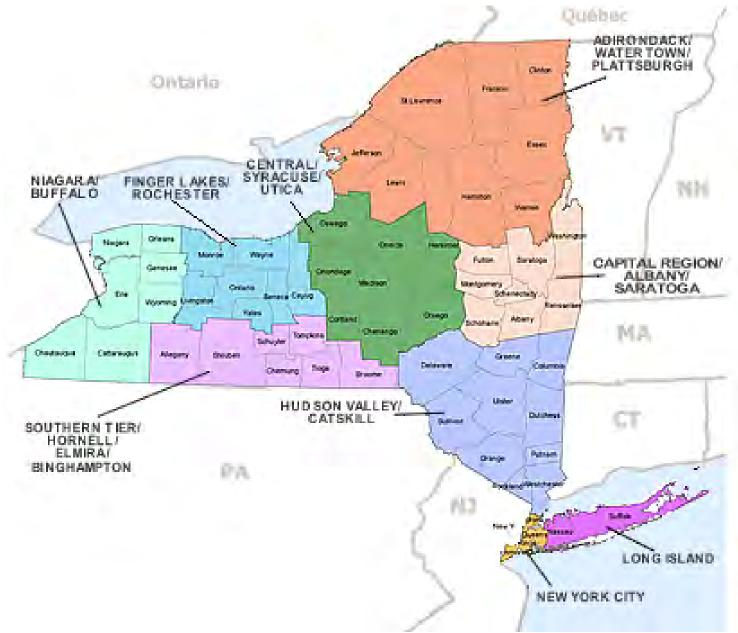
- Nuance Speech Recognition
- Integrated Multi-Modal / Multi-Agency
- Database Driven Fully Automated IVR-Menu Structure
 - Incident Reporting
 - Call transfer
 - Floodgate messages for ETO and special events
- Customized 'trees' for each of nine calling regions

Website

- Traffic Conditions (Incidents, construction, traffic cameras, speed, weather)
- Transit Conditions (Incidents, construction)
- Statewide Multi-Agency Transit Trip Planner
- Rideshare opportunities
- Travel Links (CVO, Bicycling, Tourism)



511 Calling Regions

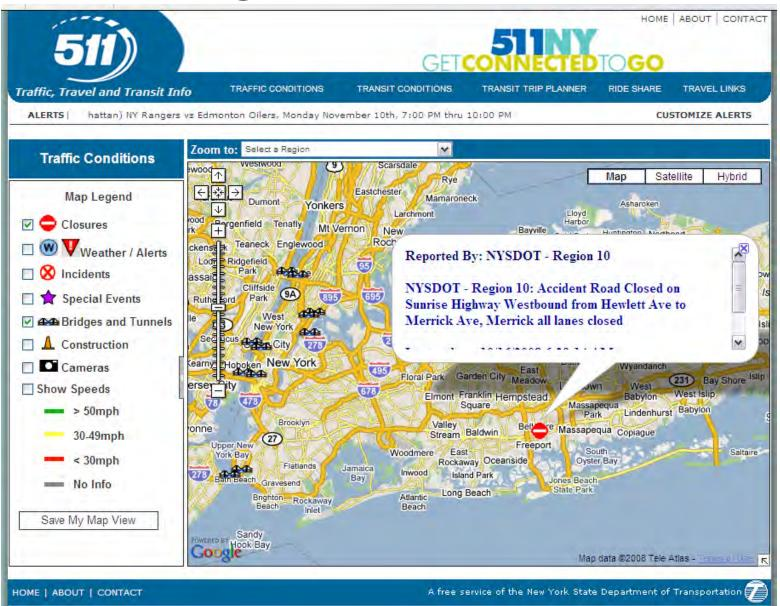




HOME | ABOUT | CONTACT

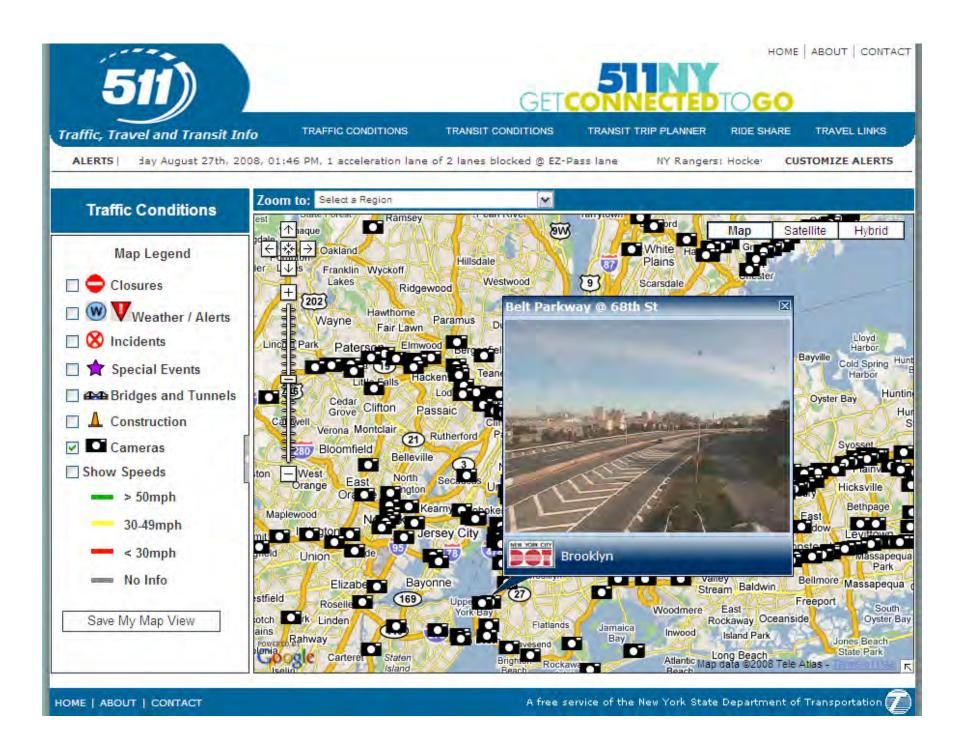
A free service of the New York State Department of Transportation 🛜

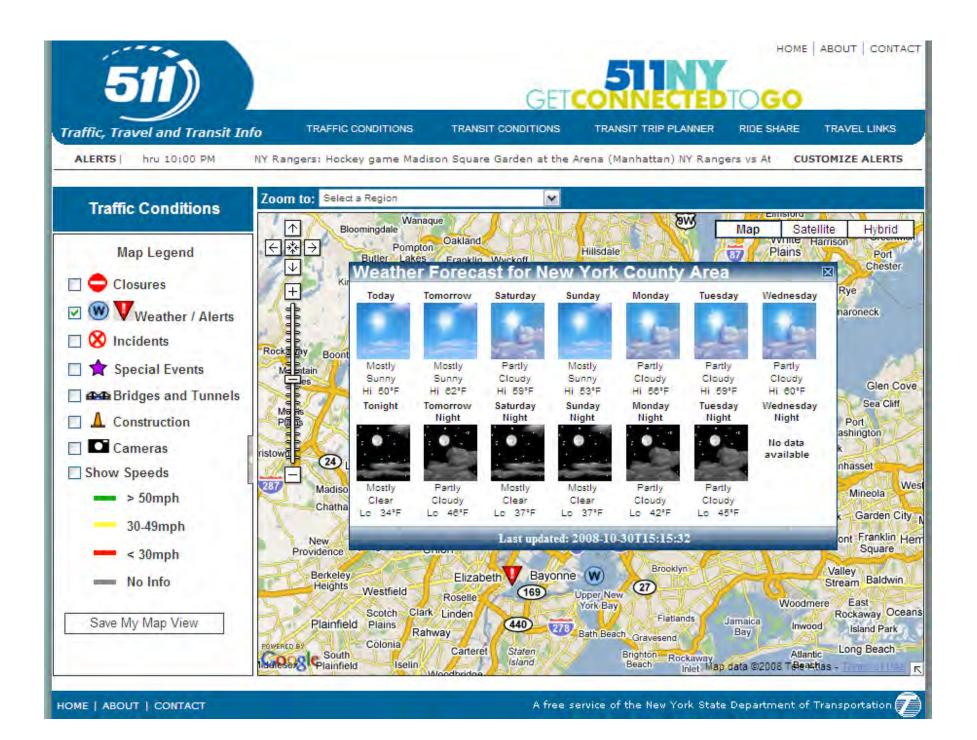
Traffic Incidents via Regional Architecture



Transit Incidents Via Regional Architecture







				HOME	ABOUT CONTACT
511)		GET	511N	EDIOGO	
Traffic, Travel and Transit Info	TRAFFIC CONDITIONS	TRANSIT CONDITIONS	TRANSIT PLANNER	RIDE SHARE	TRAVEL LINKS
	ound between Exit 39 - Gle	en Cove Road Nassau Count	y) and Exit 37	CUST	OMIZE ALERTS
he NY/NJ/CT Metro	Zoom to: Select a Re	gion			
Start Address, Intersection, or Landmark City State Zip Or Select from Recent Time: Leave After AM 10/17/2008 9 49 PM	Afford The second seco	Warwick Harriman	Peekskill 118 ony Point ity Ossining Chapp Nanuet 61 Pearl River White Plains	aqua Norwa Darie Stamford Chester	Trumbull Bridgepc Vestport
 End Address, Intersection, or Landmark City State ✓ Zip Or Select from State Trip Options: Special Needs: Fewest Transfers ✓ None ✓ Select: Carrier: Any ✓ No Preference ✓ 	Listowr Listowr Const Morrist Berke Heig	Ancoln Park hton Paterson Lodi Caldwell Clifton Caldwell Clifton Caldwell Clifton Crange Union City Irvington Newark Union Vestfield Elizabeth Bayor Iselin Carteret	Teaneck New Fort Lee West New York New York New York New York Hempst	Ien Cove Huntingto Station k Syosset estbury Hicksville Levittow Uniondale W	n Northport Commack Brentwood
Click on map to select Orgin and/or Destination Plan Trip	12062 N	lew Amboy Iswick Sayreville Raritan Bay Keansb Ick Matawan Old Bridge Morganville Red Bar	urg NK	ata ©2008 Tele Atlas	



Transit Trip Planner

- Transit Itinerary Planning System
 NYS DOT / TRANSCOM
 - All Transit Schedules for 29 County NY Metro Area
 - Expanding statewide
 - AMTRAK pilot

Step	Trip Details	Board Line:	Carrier:	Step Time:	Мар
1	Depart at: 6:30 am Go To: Nanuet Rr Station, Depart Board: Nj Transit Rail Pascack VIIy Line/Hoboken (07030) Arrive at: Hoboken Path at 7:18 am	Pascack Valley Line/Hoboken (07030)	NTRANSIT The may To On	0:48	Walkin Map
2	Depart at: 7:24 am Go To: Hoboken Sta (Path), Hudson PI & River Drive Board: Path Hob To Wtc Line/Wtc Arrive at: World Trade Center at 7:34 am 1 incident affects this line. [Show Details]	Hoboken to World Trade Center Line/ Wtc	Ратн	0:10	Walkin Map
3	Depart at: 7:44 am Go To: Fulton St 2/3/4/5, Fulton St & Nassau Board: Mta Nyc Transit/Sub Train #4/NIts Ave Arrive at: Bowling Green Station 4/5 at 7:48 am	4 Sub Train #4/Nits Ave	New York City Transit	0:04	Walkin Map



Park & Ride Information



Serviced By: MTA Metro-North Railroad NANUET MTA METRO-NORTH STATION

Amenities		Fees		Availability	
Security	No	Permit Required	No	Operator	None
Lighting	Yes	Parking Fee	No	No. of Spaces	229
Telephones	Yes	Hourly Fee (\$/hour)	1	Hrs. of Facility Operation	
Restrooms	No	Daily Fee (\$/Day)		Hrs. of Transit Operation	
Food Services	No	Weekly Fee (\$/Week)		Expected Weekday Fillup Time	
Wheelchair Access	Yes	Monthly Fee (\$/Month)	1	Expected Weekend Fillup Time	
Bike Racks/Lockers	No			Operator Comments	
Transit Avaialable	Train		1		



Airports

Link to an airport web site from the following list using our interactive map:

- Airports Scheduled Service and General Aviation
- Airport Access
- Border State Airports





Automobile

Info Access via Interactive Map

Travel and Transit Info	
Welcome to TransLinks. Click the	e Interactive Map or use Drop-down boxes for selections.
New York St	s L inks
I Falls	More ways to travel in and around NY
uklia Transportation Information in New Y	
Public Transportation Information in New Y	ADIRONDACKI WATER TOWN
. 🔊 😂 🎆 🖳	PLATTSBURGH
BIRINGA TAUTO PUBLIC PARK	CENTRAL STACUSE
Travel Type: Public Transportation 💌	BUFFALO ROCHESTER UTICA
Category: Commuter Rail Services	CAPITAL REGIO
	Warren Dream - The Control - T
511 Region: New York Metro	
511 Region: New York Metro	SOUTHERN TIER/ HORNELL/ ELNIRA/
	SOUTHERN TIER/ HUDSON VALLEY/ HORNELL/



HOME | ABOUT | CONTACT



RIDE SHARE TRAVEL LINKS

CUSTOMIZE ALERTS

ALERTS |



Commuter Information

Carpool Information

Amid high fuel prices, carpooling is a flexible, convenient, less-expensive and friendly way to travel, Carpooling also can reduce vehicle emissions to help clean New York's air. All you need is one or two other people.

NYSDOT: culvert repairs on NY 300 both directions above Nc

Vanpool Information

Vanpooling is convenient and popular, especially if your workplace is far from home. "Official" vanpools have 7 to 15 passengers, including the driver, who usually rides for free. Many services can help employers, commuters and other travelers start or join a vanpool with a common destination.

Park-and-Ride

Park-and-Ride lots can save you money and time. Park at a convenient spot near home and take a carpool or vanpool to a central location. Some lots also have commuter bus and transit connections.

Other Tips

How consumers can save when traveling alone or with others.

Carpool

Easy to get going!

- Organize Your Own Carpool
- Free Matching Service

Ride-share Service Providers will match you or your group with others heading to similar destinations through free, computer carpool matching.

Benefits

Save money:





Eye to the Future

- Explore and pursue opportunities:
 - Promote state and regional 'travel and tourism'
 - Promote sustainability
 - Advanced custom services such as 'My 511'
 - Route planning tools
 - Map and video based distribution of travel info to mobile devices
 - RSS and XML feeds
 - Premium services to defray operating costs
 - ISP Partnerships





Questions and Answers

511 NY Project Contact Information:

Todd Westhuis, P.E., Project Director NYSDOT Operations Division 518.485.0887 twesthuis@dot.state.ny.us

Mary Harding, Outreach Coordinator NYSDOT Office of External Relations 518.457.2345 mharding@dot.state.ny.us

www.511ny.org

